

Greening the Streets of South London

Owen Davies Flood Risk Manager Strategic Transportation

July 2014

Ben Addy Senior Project Officer - Communities Sustrans





Lambeth

Population = 300,000 rising to 330,000+ 2025

Dwellings = an increase of 19% or 21,000 by 2025

Water demand rising to 9.8ml/day by 2025

98% Combined system @ 1:15 design

Sewage increasing by 158ml/day by 2025

14 Critical Drainage Areas (46,000 properties)

1.02% National Flood Risk

No natural watercourses





Solutions

Sustainable Drainage

Green Infrastructure


Design

Maintenance

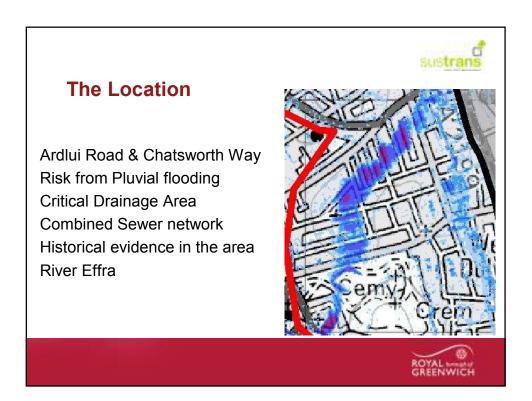
Enforcement

Blame Thames Water















Inception meeting

Bristol May 2012

Lambeth

URS

Sustrans

EPG

Site visit Dings







Surveys

Parking – Feb 2012 & 2013 Chatsworth 70% Most, Ardlui 27% Most, 70% saturation 11am-1pm (average is 35%)

ATC – 20mph zone 85th%ile Ardlui 28mph 85th%ile Chatsworth 26mph






Rain Gardens

Rule of Thumb size – 8m x 2m
Desired run off reduction – 5%
Typical depth 450mm
Traditional construction and materials

3 options

- 1) Volume = 2.05cu.m
- 2) Volume = 2.55cu.m £3,908.32 (Spon's)
- 3) Volume = 4.02cu.m £4,503.72 (Spon's)
- 1:100 26% reduction & 10hr delay 24hr summer storm
- 1:100 13% reduction & 8hr delay 24hr winter storm,





sustrans

DIY Streets

- physical traffic calming measures such as build outs, chicanes and speed tables so traffic has to slow down to negotiate them;
- psychological traffic calming methods such as trees, plants and art works which, by narrowing and softening the street, can reduce forward visibility which discourages drivers from speeding;
- features that give a message to drivers that they are entering a unique residential area where pedestrians have priority. These features could be trees, plants, children's play space or art works.

